


Local Allocation LA6 Chesham Road and Molyneaux Avenue, Bovingdon



Adopted July 2017





Foreword

Six 'Local Allocations' (Green Belt sites identified for housing development and other associated uses) were identified in the Council's strategic plan, called the Core Strategy. The Core Strategy was adopted in September 2013. Further detail on these sites is provided in the Site Allocations document adopted in July 2017.

The landowners, in partnership with the Council, have prepared master plans for each Local Allocation. These master plans add further detail to the site requirements set out in the Site Allocations document; providing further information on the design and layout of the sites.

Consultation on this site was carried out as part of preparation of the Council's Core Strategy (adopted September 2013) and through other consultation events, including those associated with the Pre-Submission Site Allocations consultation in 2014. These responses, where appropriate, have been used to help prepare the master plans. Details of the public consultation undertaken are set out in the Local Allocations master plan Consultation Report.

This master plan is intended to be read alongside the Site Allocations document.

The master plans have been updated to ensure they reflect the wording of the adopted Site Allocations document, where this has been amended through the public examination process.

The master plans seek to take forward and elaborate on the visions and principles in Policies LA1-LA6 in the Site Allocations DPD. They must be consistent with that approach and all modifications made to that document in progressing the DPD to adoption. The master plans and all indicative spatial layouts have also been prepared on the basis of technical work submitted at the time of the examination of the Site Allocations DPD.

For information, all capacities are conservative and have been prepared for housing supply and monitoring purposes. They similarly reflect only technical work available at the time of the examination of the Site Allocations DPD. However, the Site Allocations DPD makes clear that the net capacity figures specified provide an estimate of expected dwelling capacity and should not be treated as maxima.

Where proposals differ from the master plans – whether dwelling numbers or aspects of the layout, design, height and content of development – as a result of further technical studies they will need to be tested through the planning application process, which in itself will develop a finer level of detail than can be provided in the masterplans. All detailed schemes will be expected to demonstrate compliance with relevant policies and guidance.

If you have any further questions regarding any of the issues raised in this document please contact the Strategic Planning and Regeneration team on 01442 228660 or email strategic.planning@dacorum.gov.uk.

Contents

1.	Purpose	1
2.	Context	3
3.	Site Context	11
4.	Analysis of the site	14
5.	Development Constraints and Opportunities	25
6.	Master Plan Requirements	28
	Homes Principles	29
	Design Principles	30
	Landscape and Green Space Principles	31
	Highway and Access Principles	33
	Infrastructure, Services and Utilities Principles	34
	Green Belt boundary and the Countryside Principles	35
7.	Indicative Spatial Layout	36
8.	Delivery	40
9.	Supporting documents	42

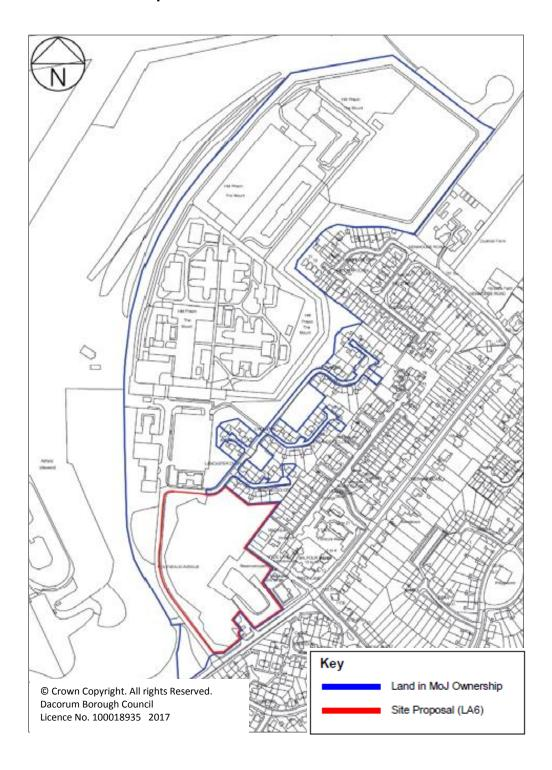
1. Purpose

- 1.1 This master plan has been prepared jointly by Dacorum Borough Council and the Ministry of Justice (MOJ), with assistance from Jones Lang LaSalle (JLL).
- 1.2 The site at Chesham Road / Molyneaux Avenue is one of a number of sites where the principle of housing development has been established through Dacorum's Core Strategy. The Site Allocations Development Plan Document (DPD) adds detail about development of the site. The Site Allocations DPD has also removed the site from the Green Belt and set a new Green Belt boundary.
- 1.3 The purpose of this master plan is to supplement the Site Allocations DPD by setting development principles and a framework through which a high quality residential scheme can be delivered on the site. It is also intended to demonstrate how the planning requirements set out in the Site Allocations DPD can be delivered and will guide future planning applications.
- 1.4 The Master Plan has been prepared in consultation with, and contribution from, key stakeholders. These stakeholders include the Local Highway Authority, Thames Water, Hertfordshire Constabulary, the Environment Agency and the Ecological and Archaeological advisers at Hertfordshire County Council.
- 1.5 Discussion with local residents during production of the master plan has helped to understand local aspirations and concerns for development on the site. The input of stakeholders and residents has helped to shape the contents of the master plan and the development principles contained within it.
- 1.6 This final master plan has been adopted by the Council as a supplementary planning document. Whilst planning applications on the site will be considered against Local Plan policies, this document provides further detail pursuant to those policies and has been the subject of public consultation. As such, it will carry weight as a material consideration, when planning applications are determined.

1.7 The document:

- Describes the site and surroundings;
- Identifies technical work that has been undertaken in order to demonstrate technical feasibility; and
- Provides and describes an indicative spatial layout, identifying principles that will be important in ensuring that the development proceeds in an acceptable manner and results in a high quality addition to the village.
- 1.8 The Ministry of Justice (MOJ) are currently the sole owner of the site (see Figure 1).

Figure 1: Land Ownership



2. Context

Planning Policy Context

- 2.1. The following section sets out the planning policy context within which the Master Plan has been prepared, and which will in turn inform future planning application(s) on the site. This includes existing national planning policy, saved policies from Dacorum Borough Local Plan (adopted 21 April 2004)¹, the adopted Core Strategy, and the Site Allocations DPD.
- 2.2. This document also reflects and takes forward a considerable period of site study and policy formulation related to the LA6 site, including engagement with the local community. This is summarised below.

National Planning Policy Framework

2.3. The National Planning Policy Framework (NPPF) adopted in 2012 and Planning Practice Guidance (PPG) represents the planning policy consideration at the national level. The Council's Core Strategy and Site Allocations DPD were prepared in the context of the NPPF and are in accordance with the provisions contained within it.

Core Strategy

- 2.4. Dacorum Borough Council's Core Strategy² was adopted on 25th September 2013 and contains the main strategic policies which will guide development in the Borough.
- 2.5. Land at Chesham Road / Molyneaux Avenue is designated as a Local Allocation within the Bovingdon Place Strategy which forms part of the Core Strategy. It is estimated that Bovingdon will accommodate up to 130 new homes between 2006 and 2031. The LA6 site is the largest of the housing sites within the village seeking to provide approximately 60 new homes.
- 2.6. Table 1 below summarises key principles of the development scheme, as set out in the Core Strategy and Figure 2 illustrates the Vision Diagram for Bovingdon from the Core Strategy:

¹ https://www.dacorum.gov.uk/home/planning-development/planning-strategic-planning/local-plan-1991-2011/local-plan-policies-(1991-2011)

Policy Advice Note assesses the consistency of the saved policies with the NPPF

² http://www.dacorum.gov.uk/home/planning-development/planning-strategic-planning/local-planning-framework/core-strategy/core-strategy-adopted-sept-2013

Table 1: Core Strategy Extract:

Location reference	LA6	
Site location	Chesham Road / Molyneaux Avenue	
Proposals	Around 60 new homes; andOpen space.	
Principles	 A mix of two storey and three storey housing including around 40% affordable homes; A contribution must be made towards educational and community facilities; The layout, design, density and landscaping must relate well to existing housing, create a soft edge with the countryside and secure a strong long term Green Belt boundary; and The impact on the local road network will be mitigated through the promotion of sustainable travel options. 	
Delivery	The proposal will be delivered as an allocation in the Site Allocations DPD where detailed planning requirements will be established.	

- 2.7. In addition, the following policies from the Core Strategy (2006–2031) are the most relevant for the development at the LA6 site:
 - Policy CS1: Distribution of Development
 - Policy CS2: Selection of Development Sites
 - Policy CS3: Managing Selected Development Sites
 - Policy CS4: The Towns and Large Villages
 - Policy CS8: Sustainable Transport
 - Policy CS9: Management of Roads
 - Policy CS10: Quality of Settlement Design
 - Policy CS11: Quality of Neighbourhood Design
 - Policy CS12: Quality of Site Design
 - Policy CS13: Quality of the Public Realm
 - Policy CS18: Mix of Housing
 - Policy CS19: Affordable Housing
 - Policy CS23: Social Infrastructure
 - Policy CS25: Landscape Character
 - Policy CS26: Green Infrastructure
 - Policy CS27: Quality of the Historic Environment
 - Policy CS28: Carbon Emission Reductions
 - Policy CS29: Sustainable Design and Construction
 - Policy CS35: Infrastructure and Developer Contributions

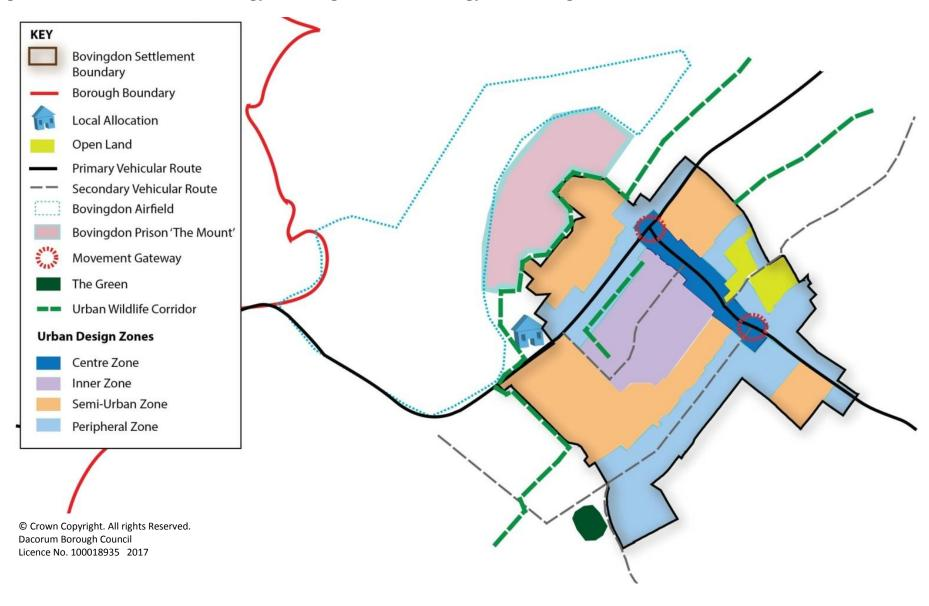


Figure 2: Extract from Core Strategy – Bovingdon Place Strategy Vision Diagram

Site Allocation DPD

- Dacorum Borough Council's Site Allocations DPD³ was adopted in July 2017 and 2.8. contains the more detailed policies and site specific proposals which are necessary to deliver the strategic policies in the adopted Core Strategy.
- 2.9. The Site Allocations DPD contains a policy for the Chesham Road / Molyneaux Avenue site (Policy LA6), together with a vision, an indicative spatial layout and a series of development principles. This is shown below in table 2. Figure 3 depicts the Bovingdon Place Strategy vision in the Site Allocations DPD.

Table 2: Site Allocation DPD Extract:

Policy LA6: Chesham Road and Molyneaux Avenue, Bovingdon

Local Allocation 6 at Chesham Road and Molyneaux Avenue as identified on the Policies Map has been released from the Green Belt and will deliver the following:

- 60 new homes
- Open space

The key development principles for the site are set out below. Further detail is in a site master plan.

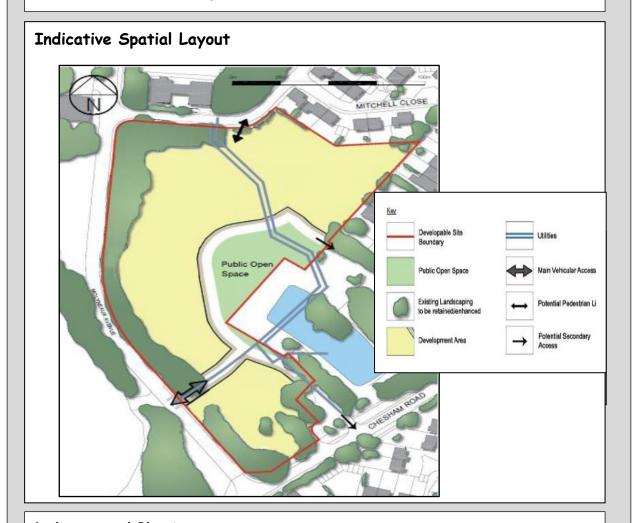
Key Development Principles

The following principles have been used to guide the site master plan and will be used to assess the subsequent planning application:

- Deliver a mix of two storey housing including 40% affordable homes.
- Provide for vehicular access off Molyneaux Avenue with pedestrian access off Chesham Road.
- Incorporate perimeter development with outward facing buildings, dual fronted properties will address corners providing surveillance over areas of open space.
- Limit buildings to two-storey given the height restriction associated with the air traffic control navigation beacon at Bovingdon Airfield.
- Appropriate landscaping to ensure that the development is well screened and that existing trees and hedges are retained where possible. Local species of trees and hedges to be introduced where needed.
- Potential for limited new vehicular crossovers to allow some direct access to properties facing Chesham Road.
- Provide for cycle and pedestrian access to Hyde Lane and Lancaster Drive.
- Layout, design, density and landscaping to relate well to existing housing, create a soft edge with the countryside and secure a strong long term Green Belt boundary.

³ Available at: http://www.dacorum.gov.uk/docs/default-source/strategic-planning/dacorum-site- allocations---sa-statement-june-2017---

 Mitigate the impact on the local road network through the promotion of sustainable travel options.

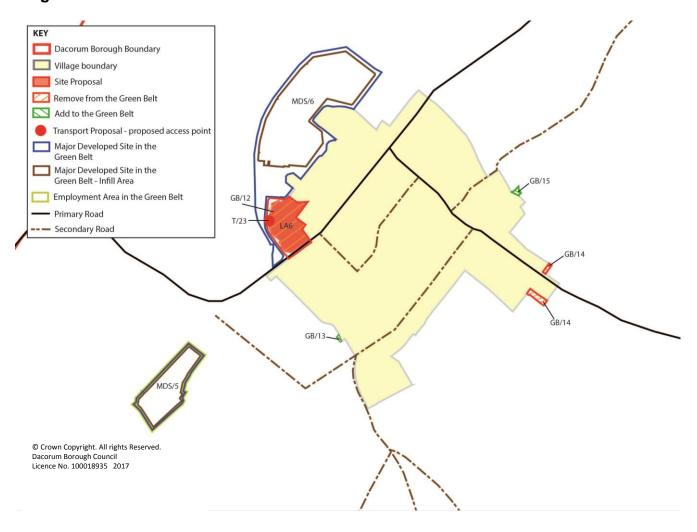


Delivery and Phasing

- LA6 is scheduled to come forward from 2021 onwards, in accordance with Policies CS3: Managing Selected Development Sites, SA1: Identified Proposals and Sites, SA8: Local Allocations and the Schedule of Housing Proposals and Sites.
- The site will be developed in a single phase in accordance with the master plan.
- No abnormal costs have been identified that would undermine the ability of this site to provide appropriate contributions towards infrastructure through CIL and Section 106, as appropriate, in accordance with Core Strategy Policy CS35: Infrastructure and Developer Contributions.
- Key planning obligations are set out in the site master plan and include 40% affordable housing and contributions towards improving local social and transport infrastructure.
- Key off-site transport works are set out in the Schedule of Transport Proposals and Sites (Proposal T/23).

- Early liaison required with Thames Water to develop a Drainage Strategy to identify any infrastructure upgrades that are_required as a result of the development in order to ensure that sufficient sewerage and sewage treatment capacity is available to support the timely delivery of this site.
- Early liaison required with the local planning authority to ensure appropriate sustainable drainage is designed into the development scheme at the early design stage.

Figure 3: Extract from Site Allocations DPD – Bovingdon Place Strategy Vision Diagram



Apart from Policy LA6, the following policies from the Site Allocations DPD are the most relevant for the development at Chesham Road / Molyneaux Avenue site:

- Policy SA1: Identified Proposals and Sites
- Policy SA3: Improving Transport Infrastructure
- Policy SA8: Local Allocation
- Policy LA1: Marchmont Farm
- Policy SA9: Sites for Gypsy and Travellers

2.10. Where there is any conflict between the requirements of this master plan and the Site Allocations DPD, the Site Allocations DPD will take precedence.

Statement of Common Ground

2.11. As part of the Core Strategy process, a Statement of Common Ground⁴ was agreed between the Council and the Ministry of Justice. This also provided further background to the site and has formed the basis for further work since that time.

Dacorum Borough Local Plan (adopted 21 April 2004)

- 2.12. Although the Core Strategy and Site Allocations DPD have been adopted, some of the Local Plan policies are still 'saved' (i.e. they remain operational). These saved policies will gradually be superseded when the Council produces the Single Local Plan.
- 2.13. The following saved Local Plan policies are particularly relevant to the development of the Chesham Road / Molyneaux Avenue site:
 - Policy 12: Infrastructure Provision and Phasing (to be read in conjunction with Core Strategy Policy CS35)
 - Policy 13: Planning Conditions and Planning Obligations
 - Policy 18: The Size of New Dwellings
 - Policy 21: Density of Residential Development
 - Policy 51: Development and Transport Impacts
 - Policy 54: Highway Design
 - Policy 57: Provision and Management of Parking
 - Policy 58: Private Parking Provision
 - Policy 76: Leisure Space in New Residential Development
 - Policy 99: Preservation of trees, hedgerows and woodlands
 - Policy 111: Height of Buildings
 - Policy 113: Exterior Lighting
 - Policy 129: Storage and Recycling of Waste on Development Sites
- 2.14. The following Local Plan appendices are particularly relevant to the development of the Chesham Road / Molyneaux Avenue site:
 - Appendix 3: Layout and Design of Residential Areas
 - Appendix 5: Parking Provision
 - Appendix 6: Open Space and Play Provision
 - Appendix 8: Exterior Lighting
- 2.15. The Core Strategy and Site Allocations DPDs will take precedence where there is any conflict in content.

http://www.dacorum.gov.uk/docs/default-source/strategic-planning/a-statement-which-the-council-agreed-with-landowners-for-submission-to-the-examination-on-the-core-strategy-(pdf-511mb).pdf?sfvrsn=0

Supplementary guidance

2.16. The Council has adopted a number of documents to supplement Local Plan and Core Strategy policies. These documents are used as material planning considerations in deciding planning applications. Where there is a conflict between their content and that of a Local Plan, the Local Plan will take precedence. The main documents relevant to the development of Chesham Road / Molyneaux Avenue are as follows:

Supplementary Planning Guidance (SPG)⁵

• Accessibility Zones for the Application of Car Parking Standards – now incorporated into the Area Based Policies SPG (2004).

Supplementary Planning Documents (SPD) and other advice⁶

- Affordable Housing (2013)⁷
- Sustainable Development Advice Note (December 2016) and associated sustainable development checklist

Community Infrastructure Levy (CIL) and Section 106 (S106) Contributions

2.17. Dacorum Borough Council adopted its charging schedule and supporting documents and policies⁸ on 25 February 2015 and thereafter implemented the charge on 1st July 2015. The Charging Schedule requires new residential and large retail developments to contribute to infrastructure via the Community Infrastructure Levy (CIL). It is expected that some of the infrastructure to support the Bovingdon site will be secured through CIL, with a limited number of contributions secured through the current S106 mechanism (see section 7 for further information).

Community Engagement

2.18. Throughout the preparation of the Core Strategy and Site Allocations DPDs, the Council has engaged with the local community to obtain their views on, and aspirations for, this site. This engagement has helped develop and refine the development principles highlighted in this master plan. For further information please see the relevant reports of representation and consultation on the Council's website⁹.

⁵ http://www.dacorum.gov.uk/home/planning-development/planning-strategic-planning/supplementary-planning-documents-(spds)

http://www.dacorum.gov.uk/home/planning-development/planning-strategic-planning/supplementary-planning-documents-(spds)

http://www.dacorum.gov.uk/docs/default-source/default-document-library/affordable-housing-spd-2013-nbsp-.pdf?sfvrsn=0

⁸ The supporting policies are the Regulation 123 List, Exceptional Circumstances Relief, Discretionary Charity Relief, and Instalments and Payment in Kind policies.

⁹ http://www.dacorum.gov.uk/home/planning-development/planning-strategic-planning/local-planning-framework/site-allocations/localallocations

http://www.dacorum.gov.uk/home/planning-development/planning-strategic-planning/local-planning-framework/site-allocations/localallocations/la6-chesham-road-bovingdon

3. Site Context

The Site and its Surroundings

Location

- 3.1. Bovingdon is a compact village in the south of the Borough of Dacorum, with a population of approximately 4,600. It is situated approximately 25 miles (30km) north west of London, 3 miles south west of Hemel Hempstead and 3 miles north east of Chesham in Buckinghamshire. The village has links to Hemel Hempstead and Chesham via the B405 (Chesham Road / Hempstead Road / Box Lane) and to the surrounding countryside and other nearby villages to the south and east via local roads.
- 3.2. The village has a vibrant (designated) Local Centre concentrated along the High Street (part of which is designated as a Shopping Area in a Local Centre), providing a range of convenience and specialist shops, pubs and restaurants. There is planning permission for a new 'Tesco Metro' store on the junction of Hempstead Road and Chesham Road, at the northern gateway to the village.
- 3.3. Local Allocation LA6 is situated to the south of HMP The Mount Prison and is separated from the prison itself by Lancaster Drive to the north. This area is referred to as "the site" within this master plan (shown on figure 4 below).

Figure 4: Aerial Photograph of the LA6 Chesham Road/Molyneaux Avenue Site



The Site

- 3.4. The site is located towards the western fringe of the village (delineated by the red line in Figure 4). It is irregular in shape and extends to approximately 2.6 hectares (ha) (approximately 6.42 acres). This includes a surface water drainage pond to the southeast of the site which occupies approximately 0.6ha (approximately 1.48 acres) of land. The balancing pond is steep sided and surrounded by a perimeter fence.
- 3.5. Access to the site is currently available from Chesham Road and Molyneaux Avenue - the latter also serving as the primary access for Her Majesty's Prison (HMP) The Mount (Photo 1), for properties on Lancaster Drive, Mitchell Close and Lysander Close. The site is bounded to the west by Molyneaux Avenue, north by Lancaster Drive, southeast by an old telephone exchange and east by residential development.
- 3.6. The site is presently vacant characterised by grass coverage, shrubs and young trees which are beginning to colonise the area. The south, west, and south eastern boundaries of the site are bordered by strips of young broadleaved planting.

Surrounding Area

3.7. On the opposite side of Lancaster Drive (to the north) lies HMP The Mount Prison and on the opposite side of Molyneaux Avenue (to the west) is part of the former RAF/ USAAF airfield. The surrounding area to the east and south is predominantly residential in character. Residential dwellings are typically semi-detached or terraced properties of two storeys in red brick and timber weather boarding under pitched or full hipped roofs.





3.8. The site is within reasonable walking distance of both the village centre (including its shops, services, pubs and restaurants, library, GP surgeries, nursery and primary school) to the east and the football and tennis clubs to the south.

4. Analysis of the site

- 4.1. This Section of the Master Plan provides an analysis of the site relating to the following:
 - Archaeology and Heritage Assets;
 - Ecology and Trees;
 - Landscape and Topography;
 - Flood Risk and Drainage;
 - Sewage Network;
 - Highways and Access;
 - Infrastructure, Services and Utilities; and
 - Other issues.
- 4.2. Technical studies that have already been completed with regard to the site are referenced as appropriate.

Archaeology and Heritage Assets

- 4.3. There are no designated heritage assets at or in close proximity to the site. The nearest listed building is the Grade II listed White Hart Cottage, a timber framed building with red brick, dating from the early 18th Century. However, this building is situated some 400 metres to the southwest of the site, separated by part of the former airfield and extensive boundary planting. The Bovingdon Conservation Area covers the southern end of the High Street, the Church and its grounds, part of Bury Farm and part of Vicarage Lane. The Conservation Area is over 600 metres to the east of the site, separated by a number of residential streets.
- 4.4. Bovingdon airfield lies to the west of the site and was established in 1941-42, with three runways (Photo 2). It was built for Bomber Command but in 1942 was allocated to the USAF, and B17 bombers began to arrive. The airfield was the closest Eighth Army Air Force base to London and the various command centres, and was a major staging post for aircraft returning to the US (including the Memphis Belle). At the end of the war it was the departure point for thousands of US servicemen returning home. In April 1946 Bovingdon was handed back to the RAF. It was used as a maintenance base by the Ministry of Civil Aviation for a time, until the USAF returned in 1952. The USAF left in 1962; three war films were subsequently made on the site. The airfield closed in 1972.

Photo 2: View across Bovingdon Airfield, looking north east. The site is screened behind the tree belt in the right of the photo.



- 4.5. Advice from the County Archaeologist is that the airfield is significant in terms of World War II (WWII) history. Evidence from the wider area also suggests there is also potential for prehistoric and Roman sites.
- 4.6. A desk-based Archaeological Assessment was carried out on the site in 2013¹⁰. The main conclusions were as follows:
 - The site lies within an area of archaeological and historical interest as there is the potential to reveal evidence of a range of periods.
 - The potential for the presence of heritage assets during prehistoric and Iron Age periods is assessed to be moderate to high. For the Roman to the start of the modern period, the potential is assessed to be low. There is a moderate to high potential for the presence of WWII assets.
 - The potential for the survival of heritage assets on the site is assessed as low, except for any WWII assets.
 - Any prehistoric heritage assets present on site would be likely of at least regional significance. Roman heritage assets would be of at least local, possibly regional significance, while Saxon assets would be of probable regional significance. Heritage assets of later periods, including WWII, may be of local significance. The likely impact of the development upon any buried heritage assets is assessed to be moderate.

Ecology and Trees

- 4.7. A Phase 1 Habitat Survey was carried out by Herts & Middlesex Wildlife Consultancy in April 2011, covering both the proposed developable area and the balancing pond within the site. The survey found no statutorily designated nature conservation sites, such as SSSIs (Sites of Special Scientific Interest) or Local Nature Reserves (LNR) either within the site or within a 2km radius of the site.
- 4.8. The main habitat and vegetation types identified were: grassland, shrub and scrub, broadleaved plantation, and the open water of the balancing pond. The south, west, and south eastern boundaries of the site are bordered by strips of young broadleaved planting. The balancing pond is steep sided and surrounded by a perimeter fence.
- 4.9. The grassland has been subject to much disturbance in the past and there are only remnants of the original pasture on the site. This is a rough and species-poor mix which was considered in the Survey to be of low to moderate ecological value. The trees within the site a mostly immature and lack features that could potentially support roosting bats.
- 4.10. No evidence of badgers or bats was recorded at the site. In terms of Great Crested Newts, the balancing pond represented a sub-optimal habitat for the protected species but the survey identified the possibility that newts may be present within the pond. Therefore, as well as an updated Phase 1 Habitat Survey (due to the elapse of time between the previous survey and the future submission of a planning application), the planning application should also be informed by a Great Crested Newt survey (and any other protected species

15

¹⁰ Archaeological Assessment Stage 1: Desk-based Assessment: Land at Chesham Road, Bovingdon, Hertfordshire (Local Allocation 6)', Archaeological Services & Consultancy Ltd, July 2013.

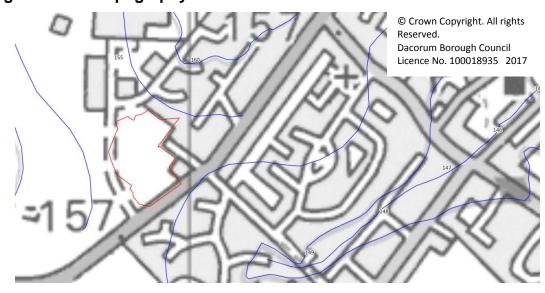
survey as recommended by the aforementioned update to the Phase 1 Habitat Survey). These species-specific surveys should identify appropriate mitigation measures (where relevant) to ensure the development does not have a detrimental impact upon the biodiversity and ecological value of the site.

- 4.11. Hertfordshire Biological Records Centre has provided the following comments in respect of the site and the Habitat Survey, which should be factored into preparation of the planning application:
 - The precise nature of ecological enhancements will need further consideration as it will depend on the precise nature of the proposed development, available space and management.
 - The creation of wildflower grasslands and or a community orchard may warrant further consideration.
 - Retention of some of the existing Green Infrastructure is supported.
- 4.12. Further context to the on-site surveys is provided in the document *Hertfordshire's Ecological Networks*¹¹ which will need to be considered in preparing proposals for the site. This will help ensure that the development seeks to protect and enhance the integrity of wider ecological networks and achieve biodiversity gains where possible, in accordance with the objectives of the NPPF.

Landscape and Topography

- 4.13. The site is situated on the Chiltern plateau at an altitude of 160m AOD. The terrain is level in the immediate vicinity of the site, but further to the north and south it undulates gently towards the Bulbourne and Chess valleys respectively (as shown in Figure 5 below).
- 4.14. The original soil is described as 'plateau drift and Clay-with-flints' (Soil Survey 1983, 582a). The underlying geology is chalk, usually at a depth of between 5m and 10m.

Figure 5: Site Topography



¹¹ Prepared by Hertfordshire Local Partnership, Herts Environmental Records Centre and Hertfordshire and Middlesex Wildlife Trust

Landscape Character

- 4.15. The site lies within the setting of the Chilterns Area of Outstanding Natural Beauty (AONB) and is characterised by Dacorum's Landscape Character Assessment (May 2004) as forming part of the Bovingdon and Chipperfield plateau (Area 107). The landscape is characterised as large, gently undulating plateau that supports a mixed farming pattern, fragmented areas of semi-natural woodland, and variable, but generally species diverse hedgerows. The site at Chesham Road/Molyneaux Avenue is consistent with this characterisation with an open green area contained by hedgerow and tree cover.
- 4.16. The objectives for this landscape character area are categorised under the 'improve and conserve' strategy. Specifically, the Landscape Character Assessment identifies that the creation and maintenance of ponds is encouraged; a landscape strategy for assimilation with Bovingdon airfield is promoted; and built development should be integrated through the use of native tree and shrub plant species. These objectives should be reflected in any Landscaping Scheme or Landscape Visual Impact Assessment submitted with the planning application.

Visual Assessment

4.17. There is a high degree of visual containment provided by the topography and existing vegetation. Such is the extent of existing boundary planting that new development at the site, of a moderate density, would not have any material visual impact on the housing areas to the south (Ashridge Close and Dinmore) and east (Hyde Lane), the prison to the north or the former airfield to the west. The only visually sensitive boundary is likely to be to the northeast, where existing houses off Mitchell Close back onto the site (Photo 3). Here, carefully planned boundary treatments and a considered urban design treatment would help to mitigate any visual impacts.

Photo 3: View across the site looking towards the existing housing in Mitchell Close.



4.18. Overall the site is very well contained and its shape and positioning relative to existing housing and the prison provides an opportunity to round off development

of this part of the village and create a clearly defined built edge. Molyneaux Avenue, immediately to the west, offers a clear barrier to future development and guards against urban sprawl. With extensive existing boundary planting, Molyneaux Avenue and the former airfield beyond, new development at the site would have very little impact on the openness of the Green Belt or the purposes of including land within it.

4.19. In summary, given the landscape and visual context of the site, it is considered that the site has the capacity to accommodate an appropriate amount of change in the context of the adjacent Green Belt designation and local landscape context. However, relevant evidence should be submitted with the planning application to demonstrate the extent of visual impacts and how these can be mitigated through appropriate planting and boundary treatments.

Flood Risk and Drainage

Flood Risk

- 4.20. The site falls within Flood Zone 1 in respect of fluvial flood risk as designated by the Environment Agency. The risk of flooding is therefore less than 1:1,000 year's chance of flooding from fluvial sources. In terms of surface water flooding, a small part of the site is considered to have a low risk. However this is unlikely to have an impact on development at the site and can be mitigated through the use of appropriate sustainable drainage system (SuDS) measures. Such mitigation measures should be set out within a site-specific Flood Risk Assessment which should be submitted with the planning application.
- 4.21. The Environment Agency has advised that the site lies within a Source Protection Zone 3 (SPZ3). Any development proposal will need to ensure that further groundwater contamination does not occur as a result of this development. Any infiltration drainage techniques will need to be carefully considered.

Water Supply and Balancing Pond

- 4.22. The Environment Agency has advised that the site lies within a Source Protection Zone 3 (SPZ3). Any development proposal will need to ensure that further groundwater contamination does not occur as a result of this development. Any infiltration drainage techniques will need to be carefully considered.
- 4.23. There is a balancing pond (reservoir) present on the site, to the southeast corner, which is associated with HMP The Mount. Access to the balancing pond is restricted. At present, the pond is used in association with HMP The Mount and it is expected that it will continue to be required for use by the prison after the site is developed. Nevertheless its use or access to it would not be prejudiced by the development of the remaining site for housing.
- 4.24. The presence of the balancing pond on the site does not affect water supply, nor does it affect site drainage. There is the potential to incorporate the balancing pond into the SuDS for the site.

Sewerage Network

- 4.25. Some off-site reinforcement of the foul water sewerage network may be required, but this should not present an over-riding constraint to development. Thames Water is presently working on an impact study looking at the capacity of Maple Lodge Treatment Works. Investment in this plant is expected to come forward in due course and developer funded studies will be undertaken to fully determine infrastructure up-grade requirements.
- 4.26. With regards to foul water drainage, Thames Water has indicated that new or upgraded drainage infrastructure is likely to be required to ensure there is sufficient capacity within the waste water network ahead of the development (see section 7 regarding delivery). Further studies will be necessary to identify capacity constraints within these existing networks and it is expected that a Drainage Strategy should be prepared by the developer to determine the exact impact and significance of infrastructure required to support the development.

Highways and Access

4.27. The site is located on the western side of Bovingdon on Chesham Road. It is therefore important to consider the relationship between the site and the rest of the village. This is especially so when it is acknowledged that transport is a key issue for the village.

Vehicular Access

- 4.28. Chesham Road is one of the primary vehicular routes through Bovingdon connecting Chesham and Hemel Hempstead, with the adjoining High Street (a designated Local Centre) providing the central area of the village. There are currently two existing vehicular access points to the site along Chesham Road and the site is also bounded to the west by Molyneaux Avenue, which is in the ownership of the Ministry of Justice (Photo 4).
- 4.29. Whilst the ownership of Molyneaux Avenue by the Ministry of Justice is purely an historic situation, there would be no objection in the future if all or part of the road was adopted by the Local Highway Authority or if further residential dwellings were serviced from Molyneaux Avenue. Molyneaux Avenue links to Lancaster Drive and already serves a number of private dwellings.
- 4.30. However, current Local Highway Authority requirements state that on a secondary distributor road there should be a separation distance of 66 metres between junctions. The installation of a vehicular access into the site off Chesham Road would not therefore be achievable. As such the proposed layout proposes the main site access from Molyneaux Avenue. However, subject to detailed discussions, the Local Highway Authority has agreed that it may be possible in the future for a small number of dwellings to be accessed directly from Chesham Road by a limited number of vehicular cross-overs.

Photo 4: The main site access – off Chesham Road (foreground), via Molyneaux Avenue (turning right)



Bus Routes

- 4.31. Existing bus routes run through Bovingdon and some also serve Chesham Road, with some stopping adjacent to the site:
 - There is a bus stop on Bus service 851 operates between Bovingdon to Chorleywood (St Clement Danes School) and only operates during school times. The bus stop is situated adjacent to the main car park of HMP The Mount.
 - Arriva Passenger Services operate a bus (52) from both Hemel Hempstead and Amersham/Chesham. This service runs Monday to Sunday (but with no evening service). The bus stop is situated adjacent to the main car park of HMP The Mount.
 - There is a bus stop on High Street at the junction of Hempstead Road, approximately 600 metres from the site where the 352 (Watford) 730/353 (Slough), 850 (Hemel Hempstead) and 851 (Chorleywood) stop.

Pedestrian and Cycle Access

- 4.32. Informal pedestrian access to the site is currently available from Chesham Road and Molyneaux Avenue - the latter also serving as the primary pedestrian access to HMP The Mount and to properties on Lancaster Drive, Mitchell Close and Lysander Close.
- 4.33. The only pedestrian and cycle access to local services is via Chesham Road which provides a route to the village centre. There are no through routes on Molyneaux Avenue, Lancaster Drive or Hyde Lane.
- 4.34. It is therefore considered that, although the site is readily accessible to the wider road network, there is an opportunity for further pedestrian and cycle routes to be implemented to, from and through the site. Pedestrian links between the site and existing residential streets, including Hyde Lane and Mitchell Close, will be expected as part of the overall development. In addition to this, there is a need for a potential pedestrian crossing between the site and Chesham Road to ensure a safe pedestrian link into the village area. These can be integrated into the development of the site during the detailed design stages.

Infrastructure, Services and Utilities

- 4.35. All utilities are available in the vicinity of the site and should be able to be extended to serve the development.
- 4.36. A utilities survey has been carried out by Groundwise to establish whether there are any utilities which act as a constraint to the development of the site. Since the site lies on the edge of the built up area, a number of services run along the adjoining roads, which can then be 'tapped in to' at the appropriate time.
- 4.37. The presence of utilities on the site does not represent an insurmountable constraint but they need to be carefully considered and any easements incorporated into development proposals. The indicative spatial layout prepared in support of this proposal takes into account these issues and has been designed to locate the foul and surface water pipeline along the internal road, thus ensuring buildings do not cover the easement. The development has also been set back from the Molyneaux Avenue frontage, therefore avoiding the gas pipeline and retaining the existing landscape screen.

Water Supply

4.38. There is a combined private foul and surface water pipe that crosses the site which is shown on the Thames Water research results. This is owned and maintained by the Ministry of Justice. It is necessary to plan for the easement of this pipe when designing the development. The infrastructure capacity is considered sufficient so extra provision should not be required.

Gas Pipeline

4.39. There is a short section of gas pipeline which runs along the frontage of the site, approximately 2 metres from the site boundary, parallel to Molyneaux Avenue. The utility searches that have been carried out do not reveal any other potential obstacles in relation to the location of equipment that could affect development of this site.

Local Services

- 4.40. The site is well served by local amenities. Along the High Street, some 10 minute walk northeast from the site, there are a number of shops, local services, pubs and restaurants (Photo 5). These include Bovingdon Library, Archway Surgery, Bovingdon Primary Academy and Bovingdon Memorial Hall. Bovingdon Pre-School is located within the Memorial Hall. Additional nursery provision is also provided on Chipperfield Road at the village's eastern extent.
- 4.41. Other amenities within close proximity of the site include Bovingdon Football Club and Bovingdon & Flaunden Tennis Club both co-located off Green Lane. There are also two churches within the village including Bovingdon Baptist Church off the High Street and St Lawrence Church off Church Street.

Photo 5: Local shops and services are focussed on the High Street to the North East of the site.



School Capacity

4.42. Bovingdon Primary Academy (with a nursery class) caters for children from ages 3-11 years (Photo 6). The academy is a 2 Form of Entry (FE) primary with 60 pupils in each year and a total of 16 classes (including the nursery). The Foundation Stage Nursery (receptions) is currently a 60 place nursery. In total, the primary academy has capacity for 480 pupils. At the time of a planning application, Hertfordshire County Council (as Local Education Authority) will advise if any additional demand from the development at the Chesham Road/Molyneaux Avenue site can be accommodated within the school's latest capacity/forecast rates.

Photo 6: The village's primary school is located on the High Street



Open Space

4.43. It is acknowledged that development of this site would therefore lead to a loss of informal open space. The site mostly consists of grassland, scrubland and broadleaved plantation which shows signs of significant disturbance with few remnants of the original pasture remaining. There is also frequent scrub invasion

- of the grassland and the site has been subject to unauthorised fly-tipping in the past.
- 4.44. The provision of new, more formal, open space within the site therefore forms a key element of the proposed scheme.

Other Issues

National Air Traffic Services

- 4.45. The National Air Traffic Services (NATS) operate and maintain an air traffic control network for airports around the country. A radar beacon is situated at Bovingdon Airfield immediately to the north and west of the site (Photo 7). The RSS Bovingdon fixed reflector table performs a valuable role in supporting the operation of Heathrow Airport.
- 4.46. Tall buildings in the vicinity of the fixed reflector table could create reflections and inhibit its use. Buildings which are significantly larger than existing buildings in the area may therefore prove problematic. As the buildings in the context of this site (i.e. those at HMP The Mount and surrounding residential areas) are typically two storeys in height, it is considered that there are no significant restriction to providing two storey residential development at this location. However, these dwellings should be no taller than two storeys.

Photos 7: The nearby NATS beacon that impacts upon building heights on the site.



Land Stability

4.47. Due to a recent small land collapse on part of the site (specifically around the balancing pond), the Homes and Communities Agency (acting on behalf of the landowners) carried out an investigative site survey to look at land stability¹². The

¹² The Council has been advised that the Homes and Communities Agency have undertaken a Preliminary Ground Condition Assessment, August 2016. Peter Brett Associates LLP. Letter dated 9/9/16 summaries the geoenvironmental remediation measures required.

geo-environmental conditions indicate that mitigation and/or remediation measures will be required as part of the proposed development. The costs of these measures are unlikely to be significant in terms of overall site viability and relate to the requirement for a layer of clean soil cover, making safe a crown hole collapse and the removal of some remains of building foundations.

5. Development Constraints and Opportunities

5.1. The LA6 proposal presents an opportunity to deliver approximately 60 homes at this site. However, as stated in the Site Allocations DPD:

"the net capacity figures specified provide an estimate of expected capacity and should not be treated as maxima. Final dwelling capacities will be tested through the planning application process, where detailed schemes will be expected to demonstrate compliance with specified planning requirements and other relevant polices and guidance."

- 5.2. There is potential for the site to provide a high quality development that responds to the surrounding context and dominant features of the site to create a strong sense of place.
- 5.3. The site is relatively unconstrained in comparison with other large development sites. However there are some key constraints and opportunities (listed below), which arise from the site analysis (Section 4). These have influenced the content of this master plan, and in particular the indicative spatial layout (Section 7) and should be taken into consideration in future planning applications.
- 5.4. Key constraints and opportunities are detailed in the box and illustrated in Figure 6.

Constraints

- Location, size and configuration of existing reservoir.
- Effect of National Air Traffic Control beacon upon maximum building heights.
- The need to protect and retain where possible existing mature hedgerows and trees.
- Location of gas pipeline crossing the site which restricts location of built development.
- The need to protect the amenity of adjoining residents on Hyde Lane and Mitchell Close.

Opportunities

- Proximity of site to local services and facilities.
- Provision of new open space and children's play area.
- Formalised pedestrian and cycle routes across the site.
- Potential to incorporate reservoir into wider area of public open space and SuDS scheme.
- Reduce incidences of illegal fly tipping in the area.
- Provision of affordable housing to help meet local needs.
- The ability to create a new, clear and defensible Green Belt boundary for the village.
- Potential to deliver a new pedestrian crossing on Chesham Road to improve pedestrian access to the village centre for residents living to the north of Chesham Road.

Relationship with Existing Area

- 5.5. The master plan needs to achieve integration with the built up area by, for example, pedestrian and cycle links, views across the site and beyond to the countryside, and by the shared use of existing facilities.
- 5.6. At the same time, the residential amenity of existing residents must be mitigated by good separation between existing and proposed dwellings, by landscaped margins to the new development, and by ensuring access arrangements do not unacceptably intensify traffic through existing primarily residential areas.

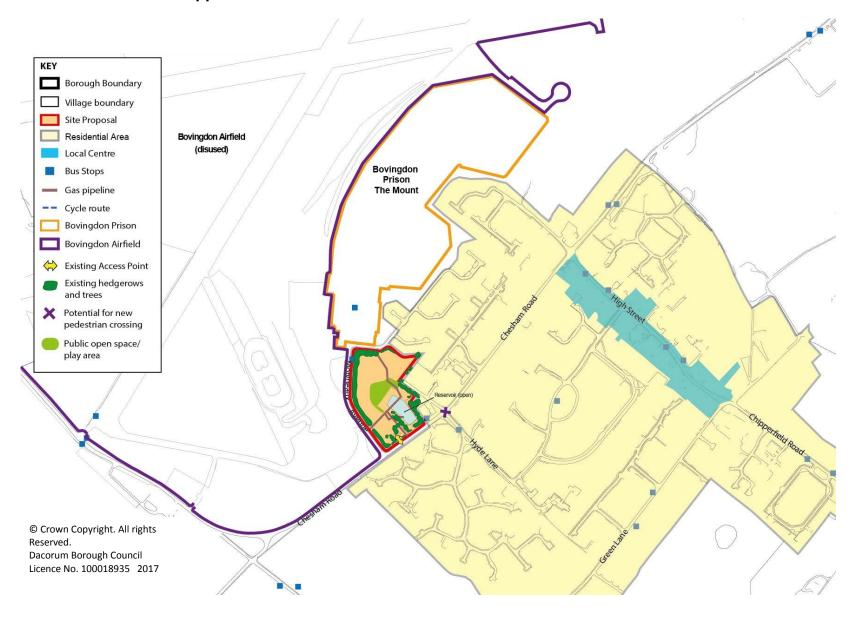
Landscape

5.7. The landscape context of the site represents an important constraint and opportunity. As shown in Figure 6 below there is key landscape features within the site that needs to be protected to ensure the development integrates well with its surroundings. These include the peripheral tree belts and the balancing pond within the site.

Sustainability

- 5.8. The development must be brought forward based on a full recognition of the varying facets of sustainable development and minimising carbon emissions. As set out in the NPPF and in the Core Strategy, there are numerous components to sustainable development. In relation to master planning, particular attention should be paid to:
 - Minimising the need to travel;
 - Minimising pollution in all forms, including emissions and ground and surface water pollution and providing natural solutions to achieve this;
 - Minimising energy use through design including considering the orientation of properties at a detailed stage in order to maximise passive solar gain;
 - Protecting and enhancing biodiversity in layout and design;
 - Using land use planning and design to improve health and well-being, for example, encouraging exercise by easy access to open space, provision of allotments to encourage healthy eating, and ensuring well designed neighbourhoods that reduce crime and the fear of crime; and
 - Integration of new communities with existing ones and maximising connectivity to shops.

Figure 6: Site Constraints and Opportunities



6. Master Plan Requirements

6.1. This master plan sets out a framework for the form that the new development will take. It includes the key requirements which should inform the detailed plans for the site as part of the subsequent planning application. The challenge is to create a sustainable place that complements Bovingdon village and integrates into the existing pattern of development.

Vision

6.2. The following vision has been established for the Chesham Road / Molyneaux Avenue site. It sets out how the development will look and relate to the wider village and countryside beyond.

Vision

This new settlement within Bovingdon will be an attractive place in its own right. Its character and appearance will complement and enhance the surrounding area of Bovingdon. Natural links will form between the new development area and the existing village.

The new areas will be a sustainable and inclusive community, designed to be safe and secure. There will be a mix of homes and tenures, accommodating both smaller households and family homes.

Proposal

6.3. This master plan supports development of the Chesham Road/Molyneaux Avenue site (LA6) for high quality residential development of approximately 60 new homes. As stated in the Site Allocations DPD:

"the net capacity figures specified provide an estimate of expected capacity and should not be treated as maxima. Final dwelling capacities will be tested through the planning application process, where detailed schemes will be expected to demonstrate compliance with specified planning requirements and other relevant polices and guidance."

- 6.4. The scheme seeks to provide a layout that integrates with the character and street pattern of neighbouring sites and wider village, whilst retaining and enhancing existing soft landscaping and providing new public open space. In this respect, new housing should be two storeys and respond to the local vernacular of the surrounding area.
- 6.5. The overarching objective is to create a high quality development which will be an attractive place for people to live, and will also provide wider benefits to the existing local community.

6.6. The development will also secure 40% of the units as affordable housing (through a Section 106 agreement) and make other contributions towards on and off-site infrastructure as required (see section 7).

Development Principles

- 6.7. A series of development principles have been established for this site which reflect and add to those set out in Policy LA6 of the Site Allocations DPD. These must be followed when developing the design of the site for a planning application. For this site the development principles are grouped into the following sub-headings:
 - Homes:
 - Design;
 - Landscape and Green Space;
 - Highways and Access;
 - Infrastructure, Services and Utilities; and
 - Green Belt boundary and the Countryside.
- 6.8. These principles reflect and elaborate on the key development principles set out in the Site Allocations DPD and will be used to assess the planning application.

Homes Principles

- Accommodate approximately 60 homes.
- Deliver a mix of two storey housing including 40% affordable homes.
- 6.9. The site will deliver approximately 60 new homes, with a mix that caters for the needs of both small households and larger families. However, as stated in the Site Allocations DPD, the net capacity figures provide an estimate of capacity. Final dwelling capacities will be tested through the planning application process, where a detailed scheme will be expected to demonstrate compliance with specified planning requirements and other relevant policies and guidance.
- 6.10. Of the total homes provided at the site, 40% will be affordable. This should comprise 75% rented and 25% shared ownership or other forms of intermediate housing (excluding shared equity housing)¹³. All affordable homes will be provided as a mix of sizes and types (flats and dwellings) to reflect local needs. At present there is an equal need for 1, 2 and 3 bedrooms.
- 6.11. Accommodation to provide supported housing and independent living (e.g. for the elderly and people with learning, physical and mental disabilities) may contribute towards the affordable housing element of the proposal either for social/affordable rent or shared ownership.
- 6.12. The Council expects affordable housing to be indistinguishable from market housing in terms of design, and to be dispersed across the site. The Council will work with Registered Providers to ensure, where feasible, a proportion of homes are delivered to meet lifetime homes standards.

-

¹³ Subject to latest Government guidance on the definition of Affordable Housing.

- 6.13. The detailed mix of tenure and type of housing will be informed by the latest advice and technical work set out in the Council's Affordable Housing Supplementary Planning Document (SPD)¹⁴, and the most up to date local housing needs information. Early liaison with a Registered Provider and the Council's Strategic Housing team is essential.
- 6.14. Homes should be designed to have a long life and adaptable internal layout, so that they are suitable for occupation by a range of people (i.e. families and/or elderly people).

Design Principles

- Limit buildings to two-storey given the height restriction associated with the air traffic control navigation beacon at Bovingdon Airfield.
- Secure high quality architectural and urban design.
- Use traditional local materials where feasible.
- Ensure sufficient, well-located parking in line with current guidelines.
- Incorporate perimeter development with outward facing buildings, dual fronted properties will address corners providing surveillance over areas of open space.
- Secure the best possible sustainability standards in design and construction.
- Houses should address streets and provide active frontages, avoiding the use of blank facades and elevations.
- Promote a good spatial layout that forms natural links with the existing settlements adjacent to the site.
- Encourage the use of high quality materials, including for pedestrian and parking areas, such as block paving.
- Ensure that car parking does not dominate the layout and that measures are taken to prevent overspill onto the open space.
- 6.15. The development will follow best practice in urban design and the principles set out in Building for Life 12¹⁵. The principles should be demonstrated as part of any planning application submission.
- 6.16. The new housing development will be immediately adjacent to existing established residential areas within Bovingdon. The development should be planned to help ensure the integration of new residents with the rest of the village. Whilst a close relationship between new and existing areas is an important aspect of the master plan, the new housing should cultivate its own character and urban design, whilst reflecting local building styles and materials. Further information regarding local building styles is contained within the Bovingdon Urban Design Assessment¹⁶.

_

¹⁴ www.dacorum.gov.uk/ahspd

Available at: http://www.designcouncil.org.uk/knowledge-resources/guide/building-life-12

¹⁶http://www.dacorum.gov.uk/home/planning-development/planning-strategic-planning/evidence-base/urban-design-assessment-2010

- 6.17. The new homes must be restricted to a maximum of two storeys due to the presence of the nearby National Air Traffic Service (NATS) control beacon and risk of reflections posed by taller buildings.
- 6.18. Parking should be well integrated into the scheme and located so as to avoid dominating the open space areas. The use of car ports and garages located to the rear and side of properties is encouraged.
- 6.19. Development will be encouraged to comply with the highest standards of sustainable design and construction. For guidance on principles of sustainability refer to Policies CS28, CS29, CS30 and CS31, and Table 10 of the Core Strategy and the Sustainable Development Advice Note 2017¹⁷. This deals with requirements relating to reducing carbon dioxide emissions, energy and water efficiency. Other factors of environmental sustainability should comply with Building Regulations. Developers will be expected to complete a Sustainable Development Checklist in support of the planning application. Further advice is available within Hertfordshire's Building Futures Design Guide¹⁸.

Landscape and Green Space Principles

- Meet Councils standards for private amenity space.
- Provide usable attractive open space, taking account of the National Playing Fields Association (NPFA) guidance.
- Design and manage the open space for clear, identifiable purposes.
- Arrange the open space to ensure a pleasant, coherent and wildlifefriendly network that links to the adjacent countryside.
- Appropriate landscaping to ensure the development is well screened and that existing trees and hedges are retained where possible. Local species of trees and hedges to be introduced where needed.
- 6.20. Open spaces are a desirable ingredient in housing development, not only as visual relief from bricks and mortar, but also to serve a number of useful recreation functions. This is particularly important where private gardens are relatively small.
- 6.21. The provision of an area of open space on the LA6 site between the housing and reservoir (balancing pond) is key to the overall design of the scheme. This space will help retain and enhance biodiversity value of the site and provide an attractive residential environment.
- 6.22. The open space area should be designed to take account of the National Playing Fields Association Standards (NPFA) (now known as the Fields in Trust) standards. As a minimum, provision should include a Local Area of Play (LAP). The minimum requirements for a LAP are as follows:
 - Fenced, unequipped area of play.
 - Minimum area 100m².

.

¹⁷ Available at: http://www.dacorum.gov.uk/home/planning-development/planning-strategic-planning/sustainable-development

http://www.hertslink.org/buildingfutures

- Located within 1 minute's walking time from home.
- Aimed at 4-6 year olds.
- 6.23. The relationship of open spaces to dwellings should be given careful consideration. They need to be designed to reflect local needs, but also to be overlooked and informally supervised by adjacent properties. The provision of seats in recreational open spaces will encourage adults to use the area and provide a general supervisory presence.
- 6.24. Existing trees and hedgerows should be retained and, where appropriate, supplemented with additional planting, using native species of local provenance. This will serve to screen the development from views within the wider landscape; create a natural boundary to the settlement edge; and will also contribute to enhancing ecological connectivity within the site and integration of such networks beyond the site boundaries (Photo 8 and 9). Planting designs should be set out within a Landscaping Scheme and submitted in support of the planning application.

Photo 8: View from Chesham Road towards the site – the boundary is heavily lined with mature trees



Photo 9: View from within the site looking towards the prison



Highway and Access Principles

- Provide for vehicular access off Molyneaux Avenue with pedestrian access off Chesham Road.
- Potential for limited new vehicular crossovers to allow some direct access to properties facing Chesham Road.
- Provide for cycle and pedestrian access to Hyde Lane and Lancaster Drive.
- Mitigate the impact on the local road network through the promotion of sustainable travel options.
- Incorporate good pedestrian and cycle access.
- Support off-site road junction improvements where appropriate.
- 6.25. The principle site access will be from Molyneaux Avenue, with the potential for a limited number of single-dwelling vehicular crossovers directly onto Chesham Road, depending upon the final site layout and subject to the Local Highway Authority's approval.
- 6.26. Details of any necessary upgrades to the existing junction of Chesham Road and Molyneaux Avenue will be advised by the Highway Authority. An estimate of the costs of improving this junction has been included in the viability assessment of the site carried out to inform the development of the Council's Community Infrastructure Levy (CIL).
- 6.27. There are a number of access points around the perimeter of the site that could be used for the creation of pedestrian and cycle linkages. This will aid integration of the site with the wider village and promote the use of non-car modes of transport.
- 6.28. Financial contributions will be required towards a new pedestrian crossing on Chesham Road to encourage residents to travel on foot to the shops and access other facilities within the village centre.
- 6.29. There is already good access from the site to existing bus routes and stops along Molyneaux Avenue. Contributions to support sustainable travel options are likely to be required.

Infrastructure, Services and Utilities Principles

- Provide appropriate contributions to support local services and facilities.
- Work with Thames Water, and others if appropriate, to ensure sufficient sewerage and sewage treatment capacity exists prior to occupation of the development.
- Incorporate SuDS measures, where technically feasible, which links to the existing balancing pond and maximises the use of this space for amenity, biodiversity and other benefits to the local area, in line with current guidance.
- 6.30. There are no known technical or capacity issues that will prevent the new development linking in to existing utilities networks.
- 6.31. However, Thames Water has indicated that new or upgraded drainage infrastructure is likely to be required as a result of the development to to ensure there is sufficient capacity within the waste water network ahead of the development. Further studies will be necessary to identify capacity constraints within these existing networks and it is expected that a Drainage Strategy should be prepared by the developer to determine the exact impact and significance of infrastructure required to support the development. Therefore the developer should liaise with Thames Water at an early stage in the pre-application process to scope out the extent of this strategy.
- 6.32. Appropriate sustainable drainage systems will be implemented within any new development where technically feasible, ensuring that the concept and design is considered at an early stage, allowing space to manage surface water, improve water quality and provide amenity space and enhance biodiversity value. Preapplication discussions with the Local Planning Authority, as well as Hertfordshire County Council as Lead Local Flood Authority (LLFA), are recommended to establish an appropriate surface water drainage strategy and SuDS design for the site. The Environment Agency is likely to require that run-off rates are no more than the site presently generates as a greenfield site. At this site, particular consideration should be given to the following aspects in relation to surface water management:
 - The location and role of the balancing pond in the layout of the site; and
 - Enabling water to infiltrate across the site.
- 6.33. This surface water drainage strategy and SUDS design should also be factored into a Flood Risk Assessment identifying areas at risk of flooding and appropriate mitigation to ensure the risk is minimised rather than exacerbated. Flood risk and surface water drainage will be considered in detail, including the implementation of appropriate SuDS measures where technically feasible, by the Local Planning Authority alongside the planning application for new homes. This will include statutory consultation with the Lead Local Flood Authority (Hertfordshire Council Council) and the attachment of any relevant conditions to any planning permission granted.

6.34. The development will be expected to make appropriate contributions towards local services and facilities (i.e. education and health), as outlined in Section 7.

Green Belt boundary and the Countryside Principles

- Layout, design, density and landscaping to relate well to existing housing, create a soft edge with the countryside and secure a strong long term Green Belt boundary.
- Reinforce the existing structural landscape features to enable a new, clear and defensible Green Belt boundary.
- Soften views of housing from the countryside by use of tree planting, by retaining appropriate tree belts and by siting open space carefully.
- Provide pleasant footpath and cycle access through the site to link to the existing highway and rights of way network.
- Retain hedgerows and trees.
- Use native species in planting schemes.
- 6.35. The proposals shown in the master plan will result in a soft edge to the extended urban area. The Indicative Spatial Layout will also offer the potential for a new, clear and defensible Green Belt boundary that will form the north-western limit of Bovingdon.
- 6.78 The degree of visual containment of the land and the mitigation of landscape and visual impacts will clearly assist in avoiding harm to the wider Green Belt from either adverse impacts on visual amenity or 'unrestricted sprawl'. Existing public rights of way and the potential to create new access routes, will provide improved opportunities for access to the countryside from the urban area.

7. **Indicative Spatial Layout**

- 7.1. The principles that are important to the success of the development are represented on the indicative site layout in Figure 7 below. The principles shown spatially are agreed and should be followed. However there is some scope for the detailed design and internal road layout to be amended in preparation of a full planning application following conclusions from relevant technical studies.
- 7.2. An indication of a potential detailed layout showing the location of individual blocks of houses is shown in Figure 8.
- 7.3. The indicative spatial layout has been established to address the development principles. These should be incorporated into the plans that are submitted for subsequent planning applications. Where details have not been established on the spatial layout, the planning application will address it, such as the design of individual buildings and the surfacing of roads. Some matters will be subject to the policy guidance in place at the time.
- 7.4. Due to the relatively small size of the site there are limited layout options. The existence of the balancing pond on site further restricts the layout.
- 7.5. The indicative layout illustrates the street layout and movement networks, including roads, footpaths and cycle ways, along with the broad mix of land uses and activities. The integration of new developments with the existing surrounding area is crucial to producing development that respects the prevailing character of the local area.
- 7.6. In terms of the development at this site, development should contribute to an existing urban structure that is safe and secure, accessible, legible, provides accessible public amenity space and provides an attractive place to live.
- 7.7. In addition to plans and drawings, the following supporting studies would be required as part of the planning application process (depending on the validation requirements at the time of submission):
 - Neighbourhood Notification Sheet;
 - Planning Statement;
 - Sustainable Development Checklist;
 - Site Waste Management Plan;
 - Tree Survey / Arboricultural Report;
 - Environmental Impact Statement¹⁹:
 - Transport Assessment;
 - Archaeological Assessment;
 - Updated Phase 1 Habitat Survey;
 - Protected Species Survey and Assessment;
 - Flood Risk Assessment;
 - **Drainage Strategy:**
 - Land Contamination Assessment Phase 1 Report;
 - Land Stability Assessment;

¹⁹ Subject to the conclusion of any Screening Opinion.

- Lighting Assessment;
- Open Space Assessment;
- Design and Access Statement with Crime Prevention Measures;
- Landscape Visual Impact Assessment;
- Landscaping Scheme;
- Affordable Housing Statement;
- Planning Obligations Draft Heads of Terms.
- 7.8. Further advice relating to validation requirements, together with any specific requirements for this site, is available from the Council's Development Management team.

Figure 7: Indicative Spatial Layout: Land Use Framework

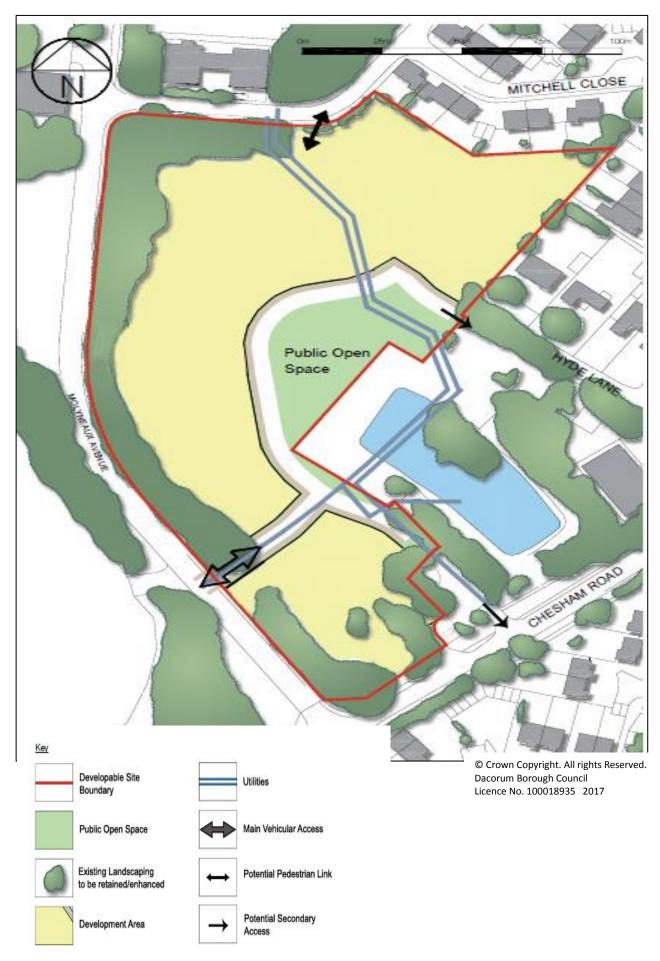


Figure 8: Indicative Spatial Layout: Potential Configuration of Homes



8. Delivery

8.1. This master plan will be used as a framework to help guide future development on the site. It elaborates on the requirement set out in the Site Allocations DPD, which forms part of the new Local Plan for Dacorum.

Ownership

- 8.2. As outlined in Section 1, the site is within the sole ownership of the Ministry of Defence (MOJ), and is surplus to their operational requirements. Figure 1 illustrates the full extent of MOJ land ownership and the land available to accommodate the development at Local Allocation LA6.
- 8.3. Whilst contained within the site, the balancing pond located in the southeast corner of the site does not form part of the developable area. It is expected that use of the pond will continue to be required by HMP The Mount after the site is developed. However, this land will form part of the wider site in terms of facilitating SuDS measures and public open space provision subject to further investigations and detailed design.

Phasing

- 8.4. In accordance with Core Strategy Policy CS3: Managing Selected Development Sites and Site Allocations Policy LA6: Land at Chesham Road / Molyneaux Avenue, the site is scheduled to be delivered in the second half of the Core Strategy period (i.e. from 2021). This position is reflected in the Site Allocations DPD. The development could be commenced earlier, but only if the monitoring of housing land supply indicates a shortfall against housing targets (as set out in Core Strategy Policy CS3: Managing Selected Development Sites).
- 8.5. The Council will require that when a planning application or planning applications are brought forward for the allocation they demonstrate compliance with this master plan and a comprehensive approach to the development of the allocation, including the nature and timing of delivery of community infrastructure and other planning obligations.
- 8.6. It is expected that that the first housing completions are expected within 12 months of the grant of full planning application. The primary access for the development and for construction traffic would be from Molyneaux Avenue. Given the limited scale of development, it is expected to be delivered in a single phase. Further construction management details will be determined as part of the planning application.

Planning Obligations

8.7. There are no known or identified abnormal development costs which would undermine the ability of this site to pay appropriate contributions towards infrastructure through the Community Infrastructure Levy (CIL), and where relevant Section 106. This viability has been confirmed through technical work prepared to inform the Site Allocations DPD.

- 8.8. The main items identified to be funded as a result of the impact of the proposed development from either a Section 106 agreement or CIL include:
 - Affordable housing provision will be in accordance with the details in the Housing section of the development principles and the Council's Affordable Housing SPD. The individual composition of the tenure will be determined at the time of the application;
 - Junction arrangements at Chesham Road and Molyneaux Avenue details of any necessary upgrades to the existing junction will be advised by the Highway Authority in accordance with Proposal T/23 in the Schedule of Transport Proposals and Sites in the Site Allocations DPD.
 - Improvements to pedestrian and cycle links location for additional / improved links are shown on the indicative layout plan. Highway Authority to advice on the provision of new a pelican / pedestrian crossing on Chesham Road, to support safe pedestrian cycle links with the High Street.
 - Contributions towards sustainable transport as advised by the Passenger Transport unit at the County Council.
 - Healthcare contributions for local services as advised by NHS Hertfordshire/Herts Valleys Clinical Commissioning Group.
 - Education contributions for local primary school provision and other educational needs, as advised by the local Education Authority.
 - On-site provision of open space to include an area of play in accordance with National Playing Fields Association (NPFA) standards, suitable for use by young children from both new and existing homes.
- 8.9. Early liaison required with Thames Water to develop a Drainage Strategy to identify any infrastructure upgrades that are required as a result of the development in order to ensure that sufficient sewerage and sewage treatment capacity is available to support the timely delivery of this site.
- 8.10. Early liaison required with the local planning authority to ensure appropriate sustainable drainage is designed into the development scheme at an early stage.
- 8.11. The detailed scope and level of requirements will be determined at the planning application stage and in accordance with policies in operation at that time.

Operation of the Prison

- 8.12. The land subject to this assessment is situated to the south of the prison and is separated from the prison itself by Molyneaux Avenue and Lancaster Drive. Both sites are in the ownership of the Ministry of Justice (MOJ). The land has never formed part of the prison itself and is not required for any future expansion.
- 8.13. The MOJ has confirmed that neither the construction nor presence of housing on the site will impact on the day to day operation of the prison.

9. Supporting documents

- 9.1. The following background documents have helped with the preparation of the Master Plan:
 - Dacorum Borough Council Affordable Housing SPD (September 2013);
 - Statement of Common Ground (prepared between Dacorum Borough Council and Ministry of Justice to inform the Core Strategy examination) (Examination Document Ref. SG7) (September 2012);
 - Minutes of stakeholder meeting (May 2013);
 - Dacorum Community Infrastructure Levy (CIL) Viability Report, DBC (July 2013);
 - Dacorum Borough Council Community Infrastructure Levy: Strategic Sites Testing, BNP Paribas (October 2013);
 - Archaeological Assessment Stage 1: Desk-based Assessment: Land at Chesham Road, Bovingdon, Archaeological Services & Consultancy Ltd (July 2013);
 - Phase 1 Habitat Survey (The Mount, Bovingdon: Ecological Survey), Herts
 & Middlesex Wildlife Consultancy (April 2011);
 - Hertfordshire's Ecological Networks: A report on the current situation and priorities for restoration, Hertfordshire Local Nature Partnership (2013); and
 - Landscape Character Assessment SPG, DBC (May 2004).
- 9.2. The documents can be viewed on Dacorum Borough Council's website, by searching for LA6 or directly via the following link.
 - http://www.dacorum.gov.uk/home/planning-development/planning-strategic-planning/local-planning-framework/site-allocations/localallocations/la6-chesham-road-bovingdon
- 9.3. The Council has been advised that the Homes and Communities Agency have undertaken a Preliminary Ground Condition Assessment, August 2016 (by Peter Brett Associates LLP), although we have not seen the content of this report. Instead the Council has seen letter dated 9/9/16 which summaries the geoenvironmental remediation measures required.